References

- [1] Aamir, M., Damyanova, D., Nichols, M.W., Radzicki, M.J., Unluaslan, E., 'Rebuilding New Orleans: An Agent-Based Modeling Approach', Department of Social Science & Policy Studies, Worcester Polytechnic Institute, Worcester, MA 01609.
- [2] Al-Ahmadi, K., Heppenstall, A., See, L. and Hogg, J., 'Modeling Urban Growth Dynamics using Cellular Automata and GIS', King Abdulaziz City for Science and Technology school of Geography, University of Leeds.
- Baptista, M., Nascimento, N., Castro, L.M.A., Fernandes, W., Barraud, S., Moura,
 P., (2007), 'Multicriteria evaluation for urban storm drainage', First SWITCH
 Scientific Meeting, University of Birmingham, UK, Jan 2007.
- [4] Benenson, I., Omer, I., 'Agent-Based Modeling of Residential Distribution', Department of Geography and Human Environment, University Tel Aviv, Ramat-Aviv, Tel-Aviv, Israel.
- [5] Bertaud, A., 'The use and value of urban planning'.
- [6] Bhunu, S. T., Ruther, H., Gain, J., '3-Dimensional Virtual Reality in Urban Management', The International Archives of the Photogrammetry, Remote Sensing and Spatial Information Sciences, Vol. XXXIV, Part 6/W6.
- [7] Bishop, I. D., Gimblett, H. R., (1999), 'Management of recreational areas: GIS, autonomous agents, and virtual reality', Environment and Planning B, Planning and Design 2000, vol. 27, pp.423-435.
- [8] Broll, W., et al., (2004), 'ARTHUR: A Collaborative Augmented Environment for Architectural Design and Urban Planning', Journal of Virtual Reality and Broadcasting, Volume I(2004), no.1, December 2004, urn:nbn:de:0009-6-348, ISSN 1860-2037.

- [9] Chauhan, K.A., Shah, N.C., Rao, R.V., (2008), 'The Analytic Hierarchy Process as a Decision-Support System in the Housing Sector: A Case Study ', World Applied Sciences Journal 3 (4): 609-613, 2008, ISSN 1818-4952, IDOSI Publications.
- [10] Coan, T.G., Holman, M.R., Steinacker, A., Wilkerson, M., 'The Developer's Decision Calculus: An Agent-Based Model of Commercial Development', Claremont Graduate University, Paper prepared for presentation at the 2008 Western Political Science Association Annual Meeting in San Diego, CA.
- [11] Furtado, B.A., Ruiz, R.M., 'An agent based model for Urban Structure: The case of Belo Horizonte – Brazil', Center for Regional Planning and Development, CEDEPLAR, Federal University of Minas Gerais, UFMG.
- [12] Garcia, A.M., Sante, I., Miranda, D., Crecente, R., 'Analysis of the Stochastic Component of Urban Models Based on Cellular Automata', Agroforestry Engineering Department, Santiago de Compostela University, Spain, proc. of the 2nd WSEAS International Conference on Urban Planning Transportation.

ww.lib.mrt.ac.lk

- [13] Hammam,Y., Moore, A., Whigham, P., and Freeman, C., (2004), 'Irregular vectoragent based simulation for land-use modeling', Presented at SIRC 2004, The 16th Annual Colloquium of the Spatial Information Research Centre, University of Otago.
- [14] Herr, C., Kvan, T., 'Using Cellular Automata to generate high-density building form', Computer Aided Architectural Design Futures, 2005, Part 5, 249-258, DOI: 10.1007/1-4020-3698-1_23.
- [15] Hessenflow, M.L., Halsing, D.L., 'A Simulation Model of Land-Use Change in the Lake Tahoe Basin of California and Nevada, as Used in a Decision-Support System', U.S. Geological Survey, Western Geographic Science Center, Menlo Park, Canada.
- [16] Jiang, B., (2000), 'Agent-based approach to modeling environmental and urban systems within GIS'.

- [17] Kocabas, V., Dragicevic, S., 'Sensitivity Analysis of a GIS-based Cellular Automata model', Simon Fraser University, Department of Geography, Spatial Analysis Modeling Laboratory, University Dr., Burnaby, BC, Canada.
- [18] Prodan, A., Prodan, R., 'Stochastic simulation and modelling', Iuliu Hațieganu University.
- [19] ReVelle, C., Bigman, D., Schiling, D., Cohon, J., Church, R., (1977), 'Facility Location: A Review of Context, free and EMS Models'.
- [20] Schevers, H., Drogemuller, R., 'Ontology Driven Concept Modeller for Urban Development', CSIRO Manufacturing and Infrastructure Technology, Victoria.
- [21] Schwarz , Nina, Haase, D., 'Urban shrinkage: a vicious circle for residents and infrastructure? - Coupling agent-based models on residential location choice and urban infrastructure development', Prsented at International Environmental Modelling and Software Society (iEMSs) 2010, International Congress on Environmental Modelling and Software Modelling for Environment's Sake, Fifth Biennial Meeting, Ottawa, Canada.
- [22] Steinicke, F., Hinrichs, K., Ropinski, T., 'Hybrid Decision Support System for 3D City Planning', proc. of the ISPRS Technical Commission II Symposium(2006).
- [23] Torrens, P.M., (2001), 'New Tools for Simulating Housing Choices', Centre for Advanced Spatial Analysis (CASA), University College, London, Paper presented at the Special Fannie Mae Foundation Session: Housing and the New Economy, Washington, D.C., May 2001.
- [24] Waddell, P., "UrbanSim: Modeling Urban Development for Land Use, Transportation and Environmental Planning", Department of Urban Design and Planning and Daniel J. Evans School of Public Affairs, University of Washington.
- [25] White, R. & Engelen, G. (1993), 'Cellular automata and fractal urban form', Environment and Planning A 25, 1175–1199.

[26] Yu, J., Chen, Y., Wu, J.P., (2009), 'Cellular automata and GIS based landuse suitability simulation for irrigated agriculture', proc. of 18th World IMACS / MODSIM Congress, Cairns, Australia, pp.13-17, July 2009.



University of Moratuwa, Sri Lanka. Electronic Theses & Dissertations www.lib.mrt.ac.lk

Appendix A

Interactions between Public Services

Table A.1 illustrates sample interactions between public services as discussed in the Chapter 4. The possible interactions between public services were displayed using the symbol ' \checkmark ' and no interactions between public services were displayed using ' \varkappa '. Each interaction were assigned with a tolerable influence level(1-10) to calculate the influence between these public services agents.



University of Moratuwa, Sri Lanka. Electronic Theses & Dissertations www.lib.mrt.ac.lk

Agent1 Agent2	Airport	Bank	Bar	Buddhist Temple	Bus Stop	Car Repair	Catholic Temple	Cemetery	Cinema	Factory	Football Stadium		Garden	Gas Station	Gov Office	Hospital	Hostel	Hotel	Library	Marsh Land	Museum	Pharmacy	Police	Post Office	Power Station	Restaurant	Road	School	Shopping Mall	House	Stadium	TV Station	Town Hall	Zoo
Airport	✓	✓	×	×	✓	~	×	×	×	~	×	✓	×	✓	×	×	×	~	×	×	×	×	×	×	✓	✓	✓	×	✓	×	×	×	×	×
Bank	✓	~	~	×	~	×	×	×	~	~	×	×	×	~	~	×	×	~	×	×	×	~	×	×	~	~	~	×	~	×	×	×	×	×
Bar	×	×	~	×	~	×	×	×	×	×	×	×	×	×	×	×	×	×	×	×	×	×	×	×	×	×	×	×	×	×	×	×	×	×
Buddhist Temple	✓	×	~	✓	✓	×	✓	×	×	✓	✓	×	×	×	×	×	✓	✓	×	×	×	×	×	×	×	×	~	×	~	×	✓	×	×	✓
Bus Stop	×	×	x	×	~	×	×	×	×	XXC	×	×	×	×	×	×	×	×	×	×	×	×	×	×	×	×	~	×	×	×	×	×	×	×
Car Repair	✓	~	×	×	~	~	×	×	1	×	V I	×	×	~	3	S	×	~	×	Se	×	×	×	×	×	~	✓	×	~	×	✓	~	×	×
Catholic Temple	✓	×	×	~	~	×	~	*	Ŵ	Ŵ.	~)* 1	×	t×2	۱Č.	×	~	×	×	×	×	×	×	×	×	×	✓	✓	✓	×	×	×	×	×
Cemetery	×	×	×	×	×	×	×	~	×	×	×	×	×	×	×	×	×	×	×	×	×	×	×	×	×	×	×	×	×	×	×	×	×	×
Cinema	×	×	×	×	~	×	×	×	~	×	×	×	×	×	×	×	×	~	×	×	×	×	×	×	×	~	~	×	~	×	×	×	×	×
Factory	×	×	×	×	~	×	×	×	×	~	×	×	×	×	×	×	×	×	×	×	×	×	×	×	×	×	✓	×	×	×	×	×	×	×
Football Stadium	×	×	×	×	~	×	×	×	×	×	~	×	×	×	×	×	×	~	×	×	×	×	×	×	×	✓	✓	×	×	×	✓	×	×	×
Forest	✓	×	~	×	×	×	×	×	×	~	×	~	×	×	×	×	×	~	×	×	×	×	×	×	×	✓	×	×	×	✓	×	×	×	✓
Garden	~	×	~	×	×	×	×	×	×	~	×	×	~	×	×	×	×	~	×	×	×	×	×	×	×	~	×	×	×	~	×	×	×	~
Gas Station	✓	~	×	×	~	×	×	×	~	×	~	×	×	~	✓	~	×	~	×	×	×	×	×	×	×	✓	✓	×	✓	×	✓	×	×	×
Gov Office	×	~	×	×	~	×	×	~	×	~	~	×	×	×	✓	~	×	×	×	×	×	×	×	×	×	×	✓	✓	✓	×	✓	×	×	×
Hospital	~	×	×	×	~	×	×	×	×	~	~	×	×	×	×	~	×	×	×	×	×	×	×	×	×	×	~	~	~	×	×	×	×	×

Hostel	×	×	~	×	~	×	×	✓	×	×	×	×	×	×	×	×	~	×	~	×	×	×	×	×	×	×	~	✓	×	×	×	×	×	×
Hotel	✓	~	~	×	~	×	×	×	×	×	~	×	×	×	×	×	×	~	×	×	×	×	×	×	×	×	~	×	×	×	×	×	×	×
Library	×	×	×	×	~	×	×	×	×	×	×	×	×	×	×	×	×	×	~	×	×	×	×	×	×	×	~	~	×	×	×	×	×	×
Marsh Land	×	×	×	×	×	×	×	×	×	×	×	×	×	×	×	×	×	×	×	~	×	×	×	×	×	×	×	×	×	×	×	×	×	×
Museum	×	×	×	×	~	×	×	×	×	×	×	×	×	×	×	×	×	×	×	×	~	×	×	×	×	×	~	×	×	×	×	×	×	×
Pharmacy	×	~	×	×	~	×	×	×	×	×	×	×	×	×	~	~	~	×	×	×	×	~	×	×	×	×	~	~	×	~	×	×	×	×
Police	×	×	~	×	~	×	×	×	×	×	×	×	×	×	×	×	×	×	×	×	×	×	~	×	×	×	~	×	×	×	×	×	×	×
Post Office	×	~	×	×	~	×	×	×	×	×	×	×	×	×	×	×	×	×	×	×	×	×	×	~	×	×	~	×	×	~	×	×	×	×
Power Station	×	×	x	×	~	×	×	×	×	×	×	×	×	×	×	×	×	×	×	×	×	×	×	×	~	×	~	×	×	×	×	×	×	×
Restaurant	✓	~	~	×	~	×	×	×	1	V*C	1×S	×	/×(×	×	C*ľ	×	Ń	/ å ,	×	×	×	* 1	×	×	~	~	×	×	×	×	×	×	×
Road	~	~	~	~	~	1	~	×	1é	C í I	Ć1	1×(×	1	esi	eś	X	1	ÍS	ste	112	Ý	on	Ś	~	~	~	~	~	×	~	~	~	~
School	×	×	~	×	~	×	×	Ń	Ŵ	Ŵ.	M	D .1	* r	t×a	Č.	14	~	~	~	×	x	~	×	~	×	×	~	~	×	×	×	×	×	×
Shopping Mall	~	~	x	×	~	×	×	×	~	×	×	×	×	~	×	×	×	~	×	×	×	×	×	×	×	~	~	×	~	×	×	×	×	×
House	~	×	~	~	×	×	~	×	×	~	~	×	×	×	×	~	×	~	×	×	×	×	×	×	~	×	~	~	×	~	~	×	×	×
Stadium	✓	×	~	×	~	~	×	×	×	×	~	×	×	×	×	×	×	~	×	×	×	×	×	×	×	~	~	×	~	×	~	×	×	×
TV Station	×	×	×	×	~	×	×	×	×	×	×	×	×	×	×	×	×	×	×	×	×	×	×	×	×	×	~	×	×	×	×	~	×	×
Town Hall	×	×	×	×	~	×	×	×	×	×	×	×	×	×	×	×	×	×	×	×	×	×	×	×	×	×	~	×	×	×	×	×	~	×
Zoo	 ✓ 	×	×	×	~	×	×	×	×	~	×	×	×	×	×	×	×	×	×	×	×	×	×	×	×	×	~	×	×	×	×	×	×	~

Table A.1 : Interactions between public services

✓ - Possible interactions

 $\pmb{\star}$ - No interactions

Appendix B

Screen Shots

When the user fed the terrain data into the system it will load map with heights as shown in Figure B.1. Then the user create one of public services in the system. As you see in the message space on left, one of the road agents are created in the city environment.

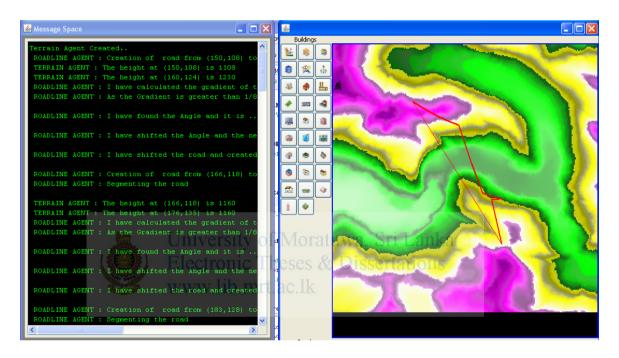


Figure B.1 : Interaction of road agent with terrain agent

Then, user can input another building service agent in to the system as Figure B.2. Here, the user input an airport agent to the system and you will be able to see the conversation between the road agent and the airport agent. The conversation is highlighted in the message space by the user to show it clearly. At first, the road agent and airport agent update their values assuming that the airport is located at its current position. Then, the road agent and the airport agent will calculate the influence between them. If influence on airport agent is higher than its tolerable influence or the influence on road agent is higher than its tolerable influence or the shifted to another position. The road agent, which is a special case of public services agents, is unmovable. Therefore, in situations where the road needs to be changed will be handle by other building services agents through shifting their positions or else, the road agent and other agent will do only value update but no influence will be calculated between them.

🛿 Message Space	
AIRPORT AGENT: Airport created at location (322,333) ROADLINE AGENT: The road segment from (150,108) to ROADLINE AGENT: The road segment from (166,118) to ROADLINE AGENT: The road segment from (163,128) to ROADLINE AGENT: The road segment from (218,145) to ROADLINE AGENT: The road segment from (218,145) to ROADLINE AGENT: The road segment from (224,170) to ROADLINE AGENT: The road segment from (242,170) to ROADLINE AGENT: The road segment from (242,170) to ROADLINE AGENT: The road segment from (254,206) to ROADLINE AGENT: The road segment from (260,224) to ROADLINE AGENT: The road segment from (267,242) to ROADLINE AGENT: The road segment from (274,260) to	
ROADLINE AGENT : The road segment from (280,278) to ROADLINE AGENT : The road segment from (295,285) to ROADLINE AGENT : The road segment from (317,289) to AIRPORT AGENT : The road segment from (297,290) to AIRPORT AGENT: Type = International Environment = Urban Height = 1005 Type Grade = 30 Env Grade = 30 Value = 60 Rate of Decay = 16 ROADLINE AGENT: Ok ROADLINE AGENT: Value decreased, therefore, you need AIRPORT AGENT: Ok	

Figure B.2 : Conversation between the road agent and airport agent

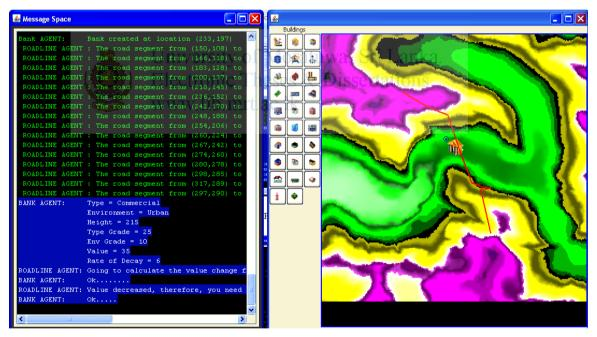


Figure B.3 : Conversation between the road agent and the bank agent

When the user created a bank in the city, the airport agent who needs to leave the position will be killed and disappeared as Figure B.3. And the bank agent started the conversation with the road agent.

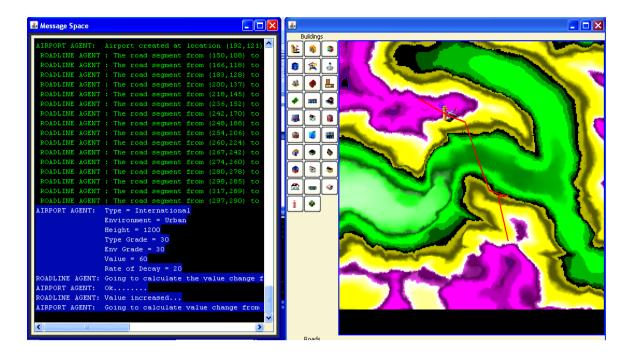


Figure B.4 : Conversation between the road agent and the airport Agent in another situation

Again, an airport agent was created at a new location which belong to a higher position of the terrain as shown in Figure B.4. This time, value of the road agent has been increased due to airport agent.

In the next scenario, resource agents have been created in the city environment without the road network as in Figure B.5. The two resource agents are airport agent and bank agent. First, the airport agent is created and it will update the message space. Secondly, the bank agent is created in the system and it also, update the message space displaying it's attributes such as the type, environment, value and rate of decay. At first, the airport agent who created first will calculate the influence from the second agent and check whether the influence exceeds its tolerable influence. If the influence is more than the tolerable influence of the airport agent it will ask the bank agent to leave the position. It influence is tolerable, then the bank agent can confirm its position.

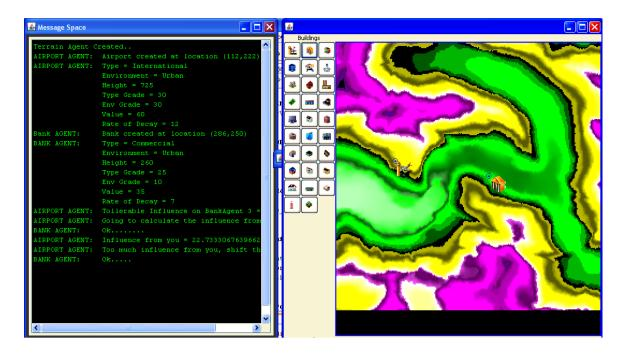


Figure B.5 : Conversation between airport agent and bank agent



Jniversity of Moratuwa, Sri Lanka. Electronic Theses & Dissertations www.lib.mrt.ac.lk

Appendix C

Evaluation Questionnaire

Evaluator disposition

1. Name : _____

2. Nature of Employment

Civil Engineers/Architects/City Planners/Surveyors

Academic Researcher

Software Developer

Other, specifically _____

- 3. Experience(in years) in the area urban planning Sri Lanka.
 - Electronic Theses & Dissertations 1-3 4-6 7-9 Above 10
- 4. Experience(in years) in the area of software programming

1-3
4-6
7-9
Above 10

The Problem

5. Have you ever felt the need to have a software for locating urban public services which can handle the complex interactions between resources?



6. Rate your overall understanding of the problem?



7. Do you think is it worthwhile to address this problem?



The Technology

8. Up to what extent do you familiar with the Multi Agent Technology?

High
Hoderate
Average

9. What do you think of using Multi Agent Technology to solve the dependency issue in locating public services?

Excellent
Satisfactory
Good
Not a good idea

Comments, if any

The Proposed Solution

10. Rate your overall understanding of the proposed solution?



11. Do you feel that the solution which is proposed from this project will be an ideal solution to address the problem?

University of Moratuwa, Sri Lanka. Yesectronic Theses & Dissertations www.lib.mrt.ac.lk

The Design

12. What is your opinion on the overall design of the An Evolutionary Approach to Locating Urban Public Services?

Excellent
□ Satisfactory
Good

Comments, if any

13. Do you think that the top level design of the Urban Public Services Locating System has covered the overall features of the solution?

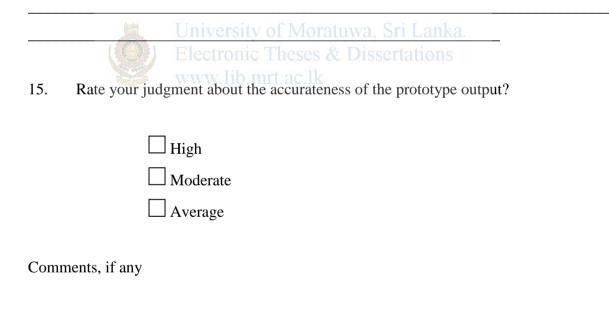


The Implementation

14. Rate the level of customizability and flexibility provided by the proposed solution for the user, in the implementation process?



Comments, if any



The Final Verdict

16. Did you find the concept behind the project appealing?

Yes
No

17. What improvements, if any, do you recommend for the proposed solution?

18. Do you feel that the proposed solution was too complex, with respect to the specified problem?



If 'Yes', state easier alternative solution

University of Moratuwa, Sri Lanka. Electronic Theses & Dissertations

19. Your comments on the overall project

Evaluator's Signature

Appendix D

Test Results

The table D.1 presents the test results that were gathered after the evaluation of the problem, technology, proposed solution, design and implementation though questionnaires(Appendix C).

The full reference for the parameter values in Table D.1 are as follows.

N - No, Y - Yes, N - Not a good idea, G - Good, S - Satisfactory, E - Excellent, A - Average, M - Moderate, H - High

Problem no	Participant1	Participant2	Participant3	Participant4	Participant5	Participant6	Participant7	Participant8	Participant9	Participant10
5	Y	Y UI	Yersi	NOLIV	Yatu	N, SL	Yanka	Y	Y	Ν
6	Μ	H El	MION	Alhe	SAS & I	Dussert	anons	А	А	А
7	Y	Y W	vYv.lib	Nrt.ac	Y	Y	Y	Y	Ν	Ν
8	А	А	А	А	А	Μ	А	Μ	М	Μ
9	S	G	G	S	S	G	S	Ν	G	G
10	М	А	М	М	М	А	А	М	А	А
11	Y	Ν	Ν	Y	Y	Y	Y	Y	Y	Ν
12	S	G	S	S	G	G	G	G	G	S
13	Y	Ν	Y	Y	Y	Y	Y	Y	Y	Ν
14	А	А	А	А	А	А	М	М	М	А
15	М	А	А	А	М	М	М	А	А	М
16	Y	Y	Y	Y	Y	N	N	Y	Y	Y
18	Ν	N	N	Ν	N	N	N	Ν	Ν	Y

Table D.1: Evaluation Results